Integrating AWiFS and Quickbird Data in Iraq

United States Department of Agriculture (USDA) Foreign Agricultural Service (FAS) Office of Global Analysis (OGA) International Production Assessment Division (IPAD) http://www.pecad.fas.usda.gov/

Dr. Bradley Doorn, PhD Director IPAD USDA Foreign Agricultural Service Brad.Doorn@usda.gov



Photo by Dr. Curt Reynolds

Iraq Operational Agricultural Monitoring Project

Objective:

Develop a rapid response framework for generating crop condition information at the national and regional level. Program efforts and image acquisition are supported by the National Geospatial Intelligence Agency (NGA) with an understanding to create timely, accurate, and analytical agro-centric products that can be implemented in the current environment and extended to similar regions around the world.

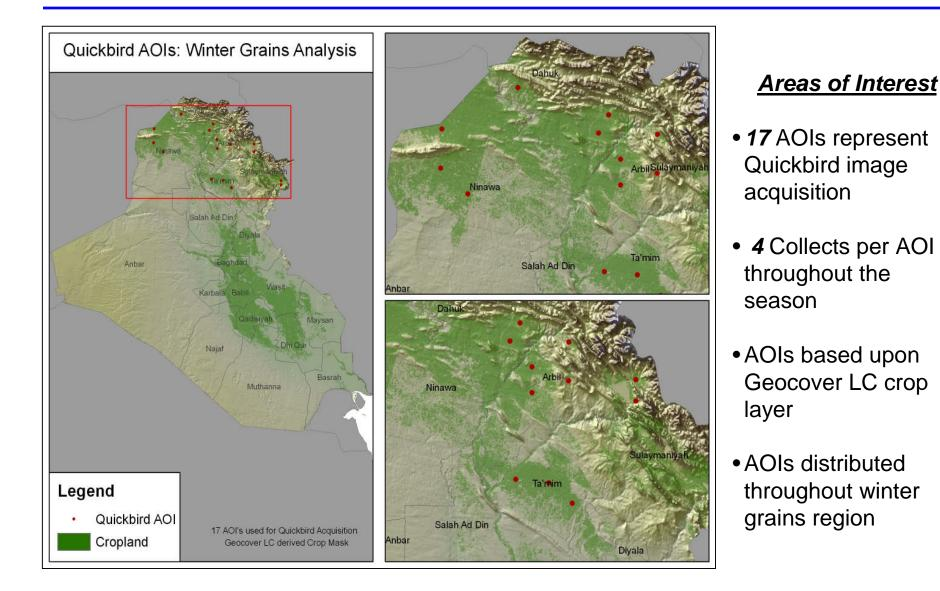


Iraq Operational Agricultural Monitoring Project

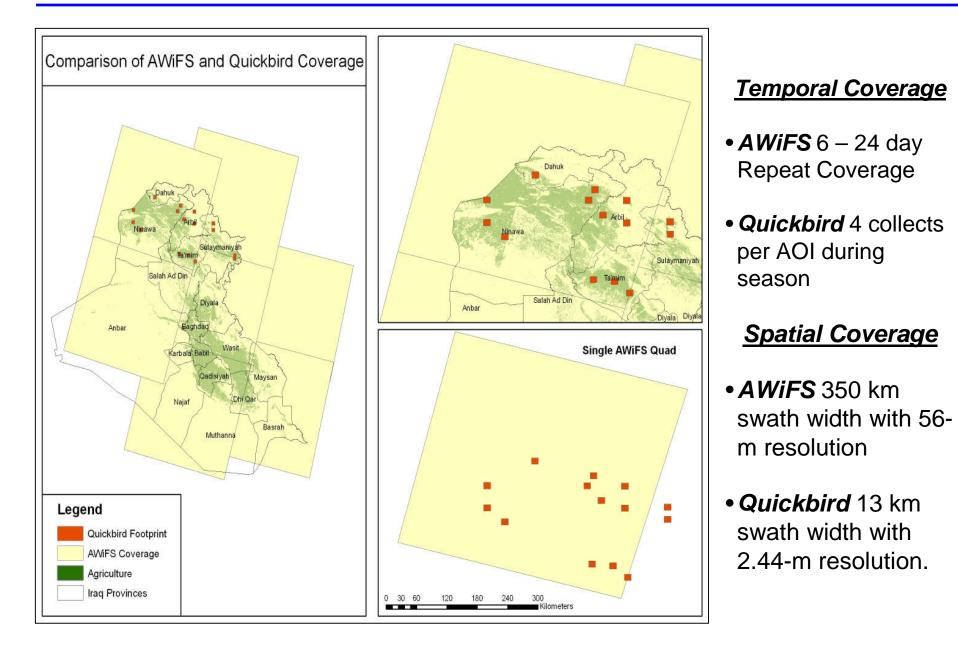
Problems:

- Validate host country agricultural production statistics
- Baseline data limited to nonexistent
- Hazardous environment for ground truth data collection **Solution:**
- Multiple resolution data integration (AWiFS and Quickbird)
- High resolution image-based ground truthing
- Contextual information to validate AWiFS analysis products
- Quickbird derived training data used for AWiFS classification

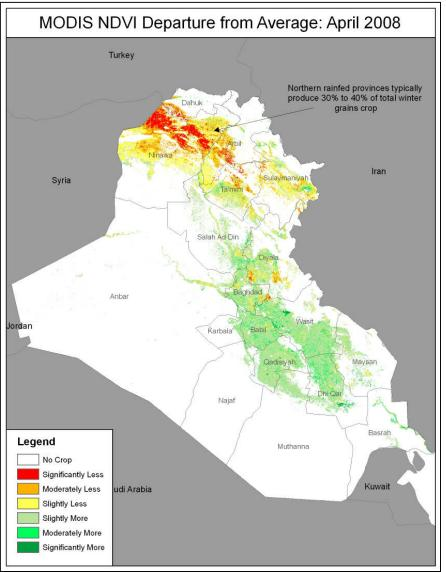
Digital Globe Quickbird Imagery: Image-based Ground Truth



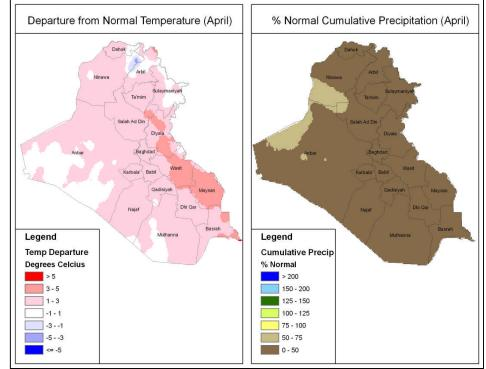
Comparison of AWiFS and Quickbird Coverage



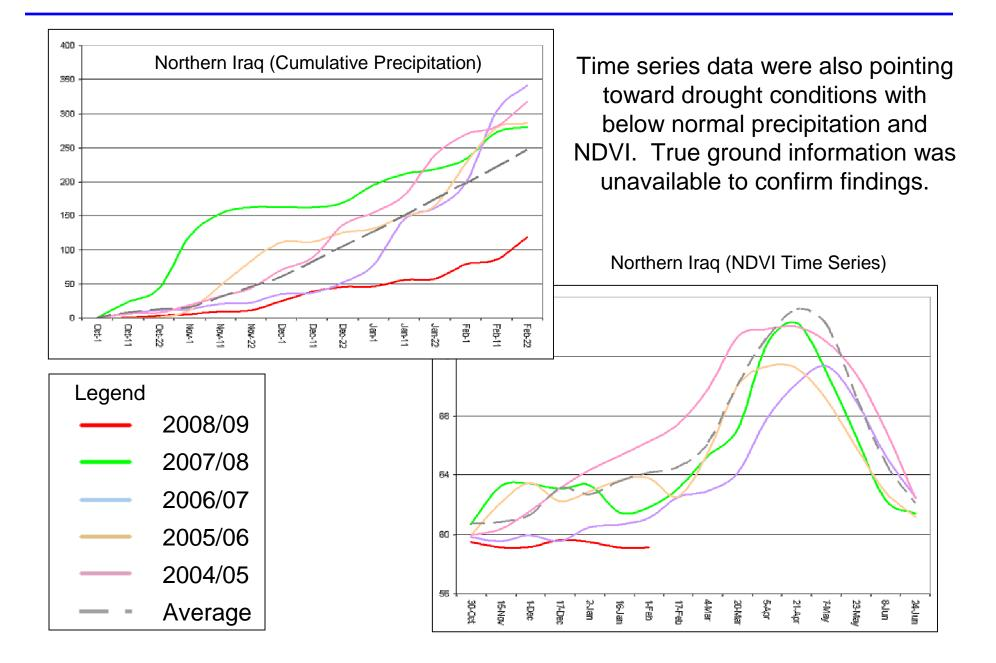
Data Sources Applied to Regional Scale Analysis



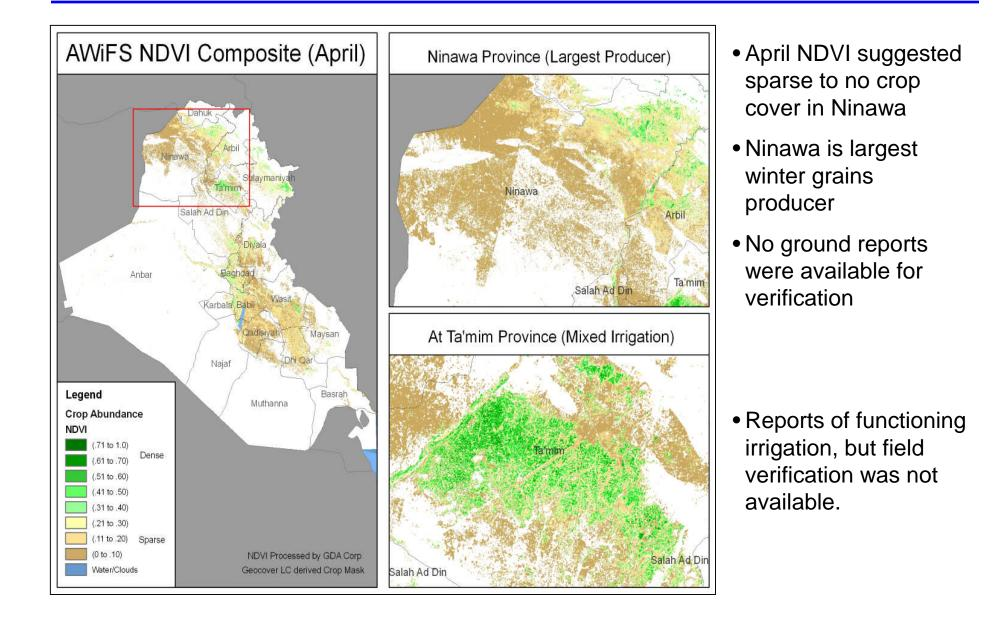
Coarser resolution agrometeorological products indicated that drought conditions were severely affecting crop production in Iraq, but ground information was unavailable to confirm findings at a large scale.



Data Sources Applied to Regional Scale Analysis

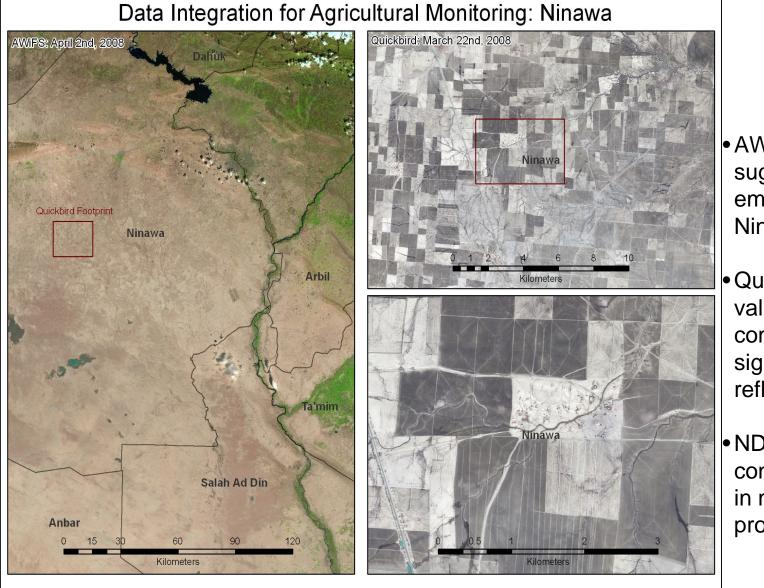


AWiFS NDVI Composite: April Peak Crop Greenup



AWiFS SASR Composite: April Peak Crop

Digital Globe Quickbird (False Color Infrared)



AWiFS SASR product developed by GDA Corp

<u>Hierarchical</u> <u>Analysis</u>

 AWiFS composite suggested no crop emergence in Ninawa

 Quickbird imagery validates AWiFS composite with no sign of near infrared reflectance.

 NDVI comparison confirms crop failure in most of Ninawa province.

Quickbird Contextual Information: At Ta'mim

Data Integration for Agricultural Monitoring: Regional to Local Scale



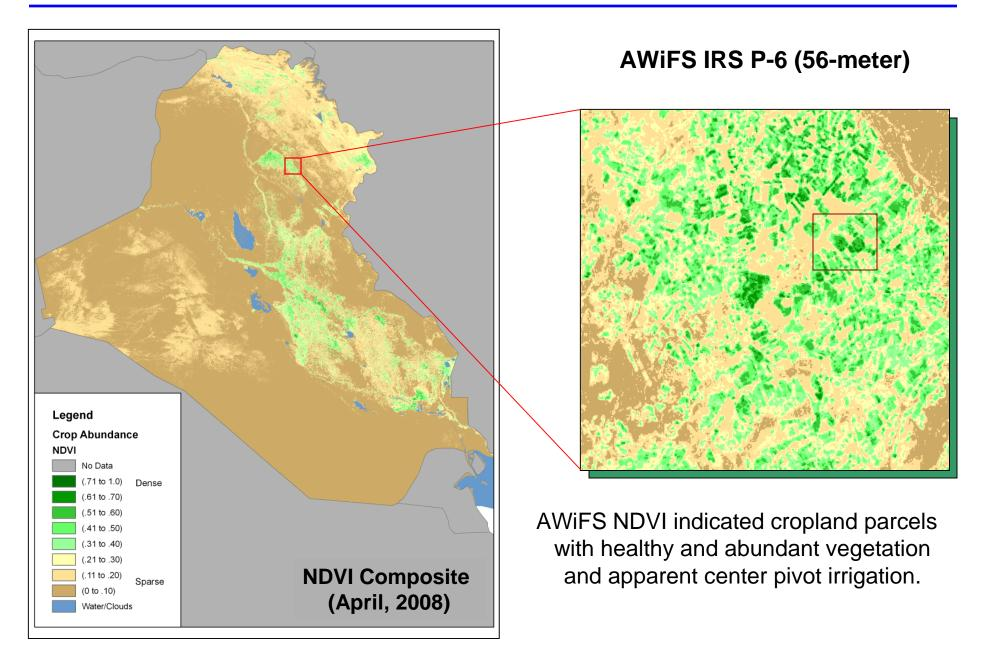
AWiFS SASR product developed by GDA Corp

Digital Globe Quickbird (False Natural Color)

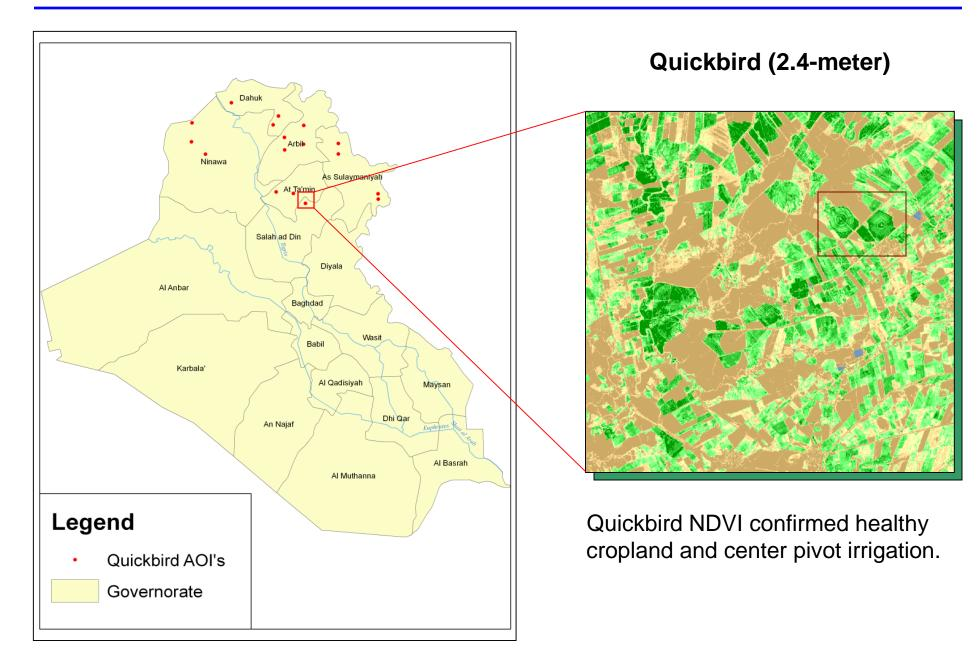
<u>Hierarchical</u> <u>Analysis</u>

- High resolution imagery aided in distinguishing working and fallow fields
- Easily discriminates agricultural vegetation from natural vegetation
- •NDVI comparison used to evaluate AWiFS product.


AWiFS NDVI Composite: Salah ad Din (April 2008)



Quickbird NDVI Composite: Salah ad Din (April 2008)



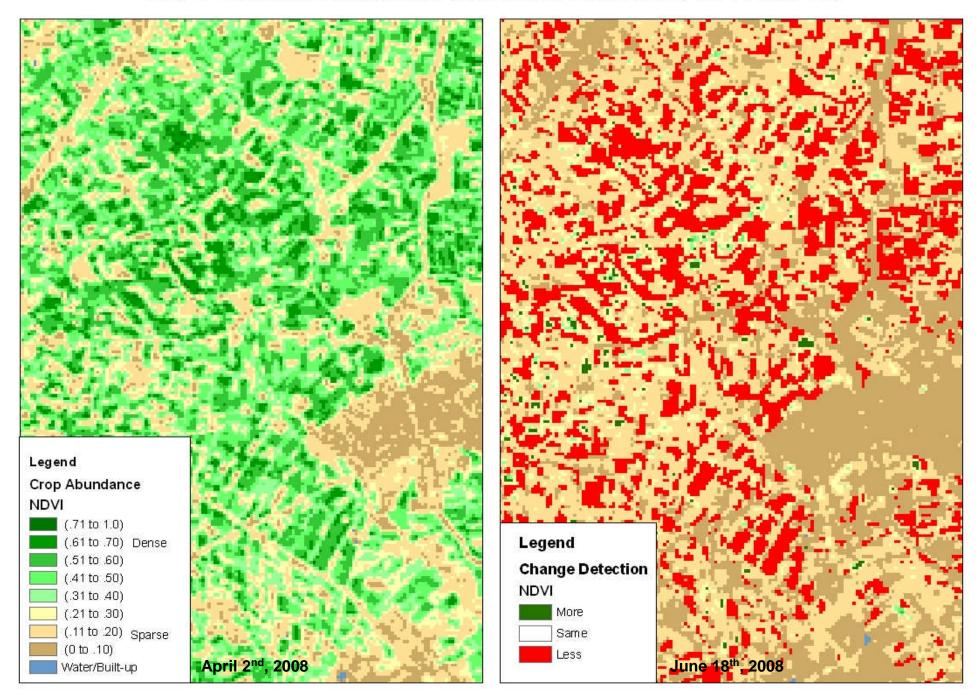
AWiFS Seasonal Comparison: April 2008 to June 2008 (AOI 14 Harvest)



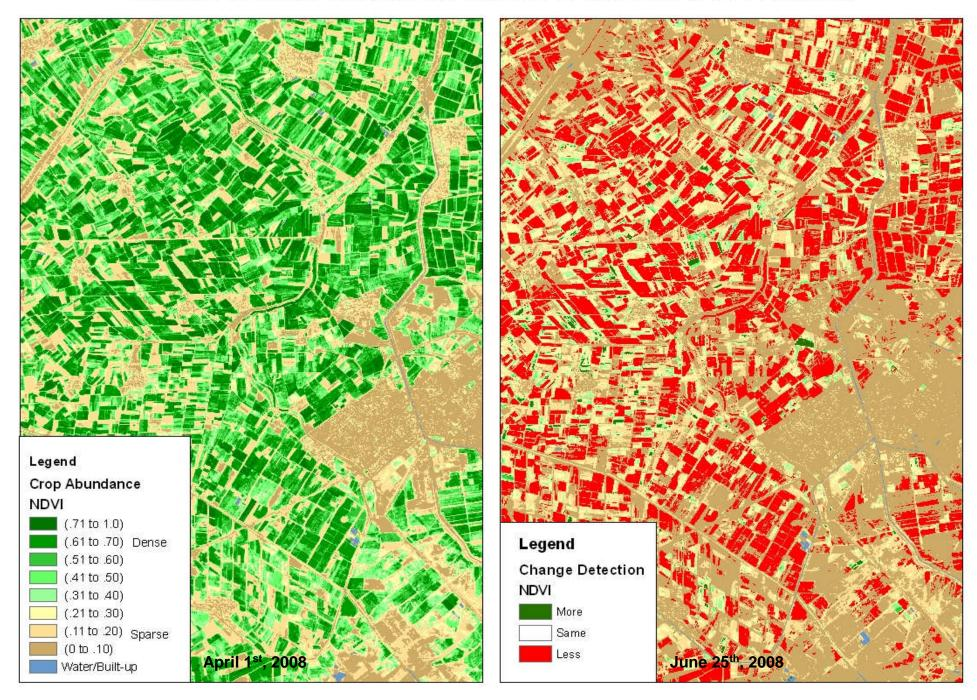
Quickbird Seasonal Comparison: April 2008 to June 2008 (AOI 14 Harvest)



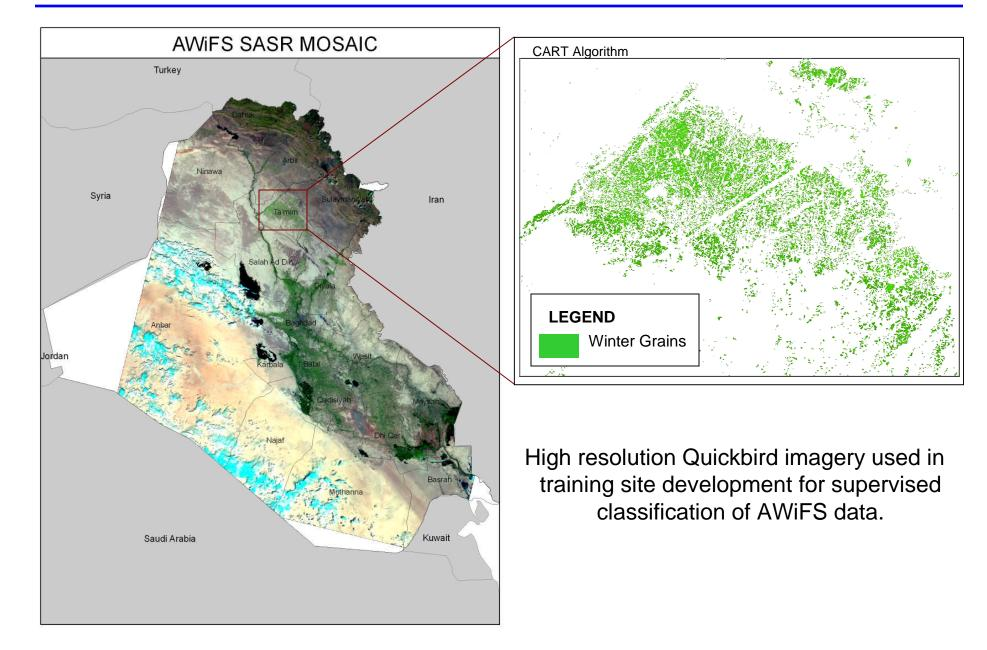
AWiFS Seasonal Comparison: April 2008 to June 2008 (AOI 14 Harvest)



Quickbird Seasonal Comparison: April 2008 to June 2008 (AOI 14 Harvest)



AWiFS Classification: Quickbird-derived Training Data



Integrating AWiFS and Quickbird Data in Iraq

United States Department of Agriculture (USDA) Foreign Agricultural Service (FAS) Office of Global Analysis (OGA) International Production Assessment (IPA) Division http://www.pecad.fas.usda.gov/

> Dr. Brad Doorn, PhD Director IPAD USDA Foreign Agricultural Service brad.doorn@fas.usda.gov



Photo by Dr. Curt Reynolds